Periphractic Space: Mapping Racial Construction in North American Urban Landscapes

JAMES C. FORREN

Dalhousie University

In Razing Africville Jennifer Nelson (2008) describes actions taken by the City of Halifax, Nova Scotia to isolate the community of Africville - African-Nova Scotians forcibly relocated in the late 1960s. The city encircled Africville with land purchases used for an infectious disease hospital and city dump among other noxious services, creating a targeted space of neglect. This common activity in North American cities constructs ideas of race by penning-in communities. It geographically restricts their movement and access to services and isolates them in the civic imagination: a condition identified by Theo Goldberg in Racist Culture (1993) as periphractic space. Rather than separating populations, however, this circumference of isolation actually facilitates activities of transgression, defilement, and return by dominant groups: a pattern of asymmetric exchange. As communities and their borders evolve over time the response of insurgent groups for greater social and political incorporation challenges and weakens the conscriptions of the periphractic boundary.

Through a method of mapping which incorporates social and technical instruments like timelines, oral histories, city reports, archived surveys, and GPS data this paper traces the penningin of African-Nova Scotian owned properties and the ensuing tug of war for land ownership between the dominant and insurgent populations of Halifax. This process synthesizes fragmented sources, visualizing the progression of this particular urban geography and enabling us to empirically test Goldberg's thesis of periphractic exclusion and uncover patterns of activity which resist it. The outcomes of the research support the design of an interpretive landscape program , the Africville Walk, undertaken in partnership with the Africville Museum.

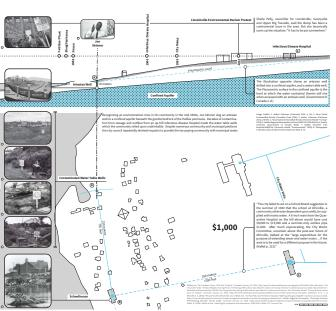
The Ethical Imperative 28

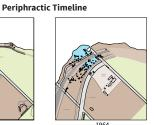
Periphractic Space: Mapping Racial Construction in North American Urban Landscapes



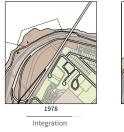



Skinner's Well





Exclusion

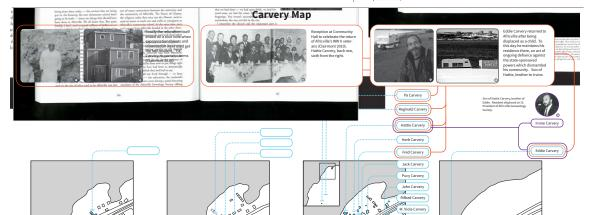




Incorporation



Periphractic Timeline conducts an empirical study of land ownership p to illustrate the geographic operation of periphractic exclusion in Nortl demonstrate Goldberg's thesis of Exclusion (the isolation of communities), by a dominant class), and incorporation (the shift in values, culture, and ownership of the control of the shift in values, culture, and ownership of the control of the shift in values, culture, and ownership of the control of the shift in values, culture, and ownership of the control of the shift in values, culture, and ownership of the control of the shift in values, culture, and ownership of the control of the shift in values, culture, and ownership of the control of the shift in values, culture, and one control of the shift in values, culture, and ownership of the shift in values, culture, and



this have been a crucial identifier to the Africal Item 200 protested from the Section 1 and 1 a

ites through space and time and the damage wrought by their rupture through "integration in Razing Africulie Jennifer Nelson (2008) describes actions taken by the City of Halifax, Nova Scotia to isolate the community of Africulie – African-Nova Scotians forcibly relocated in the late 1960s. The city encircled Africulie with land purchases used for an infectious disease hospital and city dump among other noxious services, creating a targeted space of neglect. This common activity in North American cities constructs ideas of race by penning-in communities. It geographically restricts their movement and access to services and isolates them in the civic imagination: a condition identified by Theo Goldberg in Rocist Culture (1993) as periphractic space. Rather than separating populations, however, this circumference of isolation actually facilitates activities of transgression, defilement, and return by dominant groups: a pattern of asymmetric exchange. As communities and their borders evolve over time the response of insurgent groups for greater social

and political incorporation challenges and weakens the conscriptions of the periphractic boundary.

periphractic boundary. Through a method of mapping which incorporates social and technical instruments like timelines, oral histories, city reports, archived surveys, and GPS data this paper traces the penning-in of African-Nova Scotian owned properties and the ensuing tug of war for land ownership between the dominant and insurgent populations of Halifact. This process synthesizes fragmented sources, visualizing the progression of this particular urban geography and enabling us to empirically test Goldbergs thesis periphractic exclusion and uncover patterns of activity which resist it. The outcomes of the research support the design of an interpretive landscape program, the Africville Walk, undertaken in partnership with the Africville Museum (Forrer 2017).

